








The National Center's Data System: Improvements **Ahead**

Seth LaJeunesse

Harnessing the Power of Data to Support Kids Walking and Biking Webinar July 27, 2016



The National Center's Data System

Developed in 2007 through an agreement with FHWA

Purpose: Provide a centralized and standardized means of monitoring school travel patterns and parents' perceptions about active school travel



Welcome to the National Center for Safe Routes to School's e

For information on the changes, please see the list of New Features document. For additional please see the Navigating the Data System document. If you have any questions, please emastaff will return your email within 24 business hours. We hope you enjoy our system's change the staff will return your email within 24 business hours.

Welcome to the National Center for Safe Routes to School's online tracking system for local regional SRTS champions to enter and view data collected using the standardized Student Ti

To enter your SRTS data, please create a New User account or log in if you are a returning us

Login for Returning Users	New Users
Email	First Name
Password	Last Name
	Email
Log In	Phone

Data Collection Instruments

Parent Survey

Parent Survey About Walking and Biking to School										
Dear Parent or Caregiver, Your child's school wants to learn your thoughts about children walking and biking to school. This survey will take about 5 - 10 minutes to complete. We ask that each family complete only one survey per school your children attend. If more than one child from a school brings survey home, please fill out the survey for the child with the next birthday from today's date. After you have completed this survey, send it back to the school with your child or give it to the teacher. Your responses will be kept										
confidential and neither your name nor your child's name will be associated with any results. Thank you for participating in this survey!										
+ CAPITAL LETTERS ONLY – BLUE OR BLACK INK ONLY + School Name:										
School Name:										
4 100-4 1-4 1-4 1-4 1-4 1-4 1-4 1-4 1-4 1-4 1										
1. What is the grade of the child who brought home this survey? Grade (FK,K,1,2,3) Grade (FK,K,1,2,3)										
2. Is the child who brought home this survey male or female?										
3. How many children do you have in Kindergarten through 8 th grade?										
4. What is the street intersection nearest your home? (Provide the names of two intersecting streets)										
<u> </u>	and									
Place a clear 'X' inside box. If you make a mistake, fill the entire box, and then mark the correct box.										
5. How far does your child live from school? Less than ¼ mile										
Place a clear 'X' inside box. If you make a mistake, fill the entire box, and then mark the correct box. + 6. On most days, how does your child arrive and leave for school? (Select one choice per column, mark box with X)										
Arrive at school Leave from school										
Walk	Walk									
Bike	Bike									
School Bus	School Bus									
Family vehicle (only children in your family)	Family vehicle (only children in your family)									
Carpool (Children from other families)	Carpool (Children from other families)									
Transit (city bus, subway, etc.)	Transit (city bus, subway, etc.)									
Other (skateboard, scooter, inline skates, etc.)	Other (skateboard, scooter, inline skates, etc.)									
+ Place a clear 'X' inside box. If you make a mistake, fill the entire box, and then mark the correct box +										
7. How long does it normally take your child to get to/from										
Travel time to school Less than 5 minutes	Travel time from school Less than 5 minutes									
5 – 10 minutes	5 – 10 minutes									
11 – 20 minutes	11 – 20 minutes									
More than 20 minutes	More than 20 minutes									
Don't know / Not sure	Don't know / Not sure									
+	+									

Student Travel Tally

	ITAL	LETT	ERS	10	NLY	– в	LU	ΕO	R B	LAC	CK I	INK	(0	NL	Y																+	
School Name	:		_	_	_	_	_	_	_	_	_		Tea	ch	er's	First	N	ame:		_	I	ea	che	r's	Last	N	me	: _	_	_	_	
	Ш	Ш	\perp	L	Ш	⊥	⅃	T	L	L	L		Ш			Ш	l	┸		Ш	L	⅃	┙		⅃	_	┙	⊥	L	L	1	
Grade: (PK,K,			М	М] [D	D	Ĺ	Y	Υ	Υ]			1	5		lnesc														
(Three day Please do Please do Before askii Student ma' Ask your st Then, rerea number in Follow the: You can con Please cond Step 1. Fill in the we	not co ng you y only udents d each each same p nduct th	answin an	er the lents er on group ver d lure to unts int re	to rece. p the hoice for the once gard	e que e ano	their stion recuestion day of w	on North	low the How during a	day plea did num v do ing	you ber you the dition	ead of s u pl cour s (i.	rive stude lan nt pi .e.,	e at ents to I leas ask	sch tha leav e as the	nool et ra ve f sk st se q	toda ised to or ho uden uestic	me ts l	ir han e afte ooth t	ds f er se he s	or e cho cho day	ol?" ol a s, to	rriv	ace	ju nd e	st or	ne i	chai	ract	er o	or		
	number of students in each class Weather Student																															
Key	S= st R= ra O=ov SN=s		Number in class when count made			-				-						c	Only with Children from			Riding with children from other families			m	City bus, subway, etc.				Skate-boar scooter, et				
Sample AM	s	N		2	0			2				3				8			3			1]			_	3			1]	
Sample PM		R		1	9			3				3				8	I		1			I	2			1	2			Ι		
Tues. AM			I			I	I	Ι	1							I	Ι				I	I					I	I	I	Ι	I	
Tues. PM								I	1								I					I				I	J			Ι	Ī	
Wed. AM						I		Ι	1								I					I						Ī		Ι		
Wed. PM			I					Ι									I					I		Ī				I		Ι]	
Thurs. AM							I	Ι									I				I	J			I				Γ	Τ]	
Illuis. Ari		П		Γ			T	Τ	I								I	Γ			I	J			T	J		T	Γ	Τ]	
Thurs. PM					_				-										_	m t					-	-					-	

Use of Data System to Date

As of July 2015, SRTS data system had:

- 1.4 million parent surveys
- 317,000 travel tallies
- from 14,000 schools



Safe Routes to School Data Collection System

Welcome to the National Center for Safe Routes to School's e

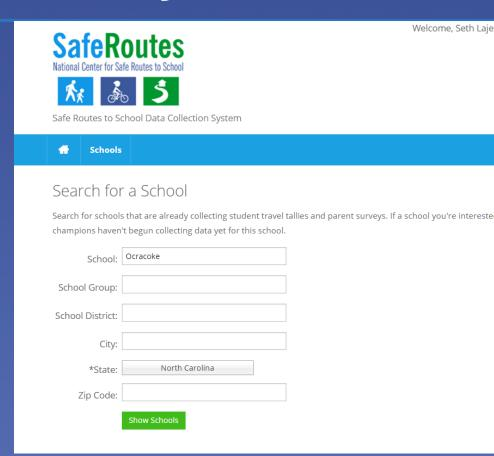
For information on the changes, please see the list of New Features document. For additionable please see the Navigating the Data System document. If you have any questions, please employed will return your email within 24 business hours. We hope you enjoy our system's change

Welcome to the National Center for Safe Routes to School's online tracking system for local regional SRTS champions to enter and view data collected using the standardized Student Ti

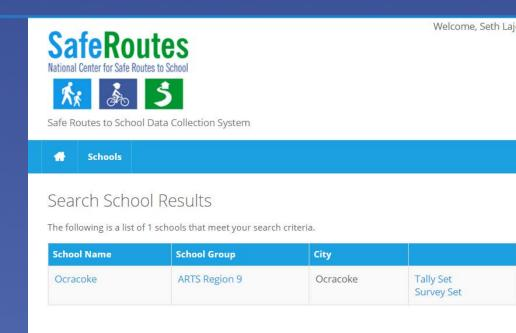
To enter your SRTS data, please create a New User account or log in if you are a returning us

Login for Returning Users	New Users
Email	First Name
Password	Last Name
	Email
Log In	Phone

Open to anyone who signs up at saferoutesdata.org



Can see any school's data collection activity




Including which forms they used, when they used them and how many they collected



- Under agreement with FHWA, data in system are owned by state DOTs
- Users create data accounts and allow others to view, edit, and download reports

Data System Reports

Reportslike these



0 10 20 30 40 50 60 70 80 9

Percent of Responses

What's Next for the Data System?

- Two main improvements:
 - 1. Going Paperless
 - 2. Going Mobilefriendly



What will Stay the Same?

- Paper forms will still be available
- The National Center will continue to process paper forms until November
 15. Thereafter, users will have to enter in paper forms via saferoutesdata.org



How will the Data System Change?

- Introduction of "self-service" online parent survey
- Introduction of online classroom tally
- Creation of mobile friendly online data entry, making it easier than ever to enter paper forms into saferoutesdata.org

Thank you!

Seth LaJeunesse

Associate Director

National Center for Safe Routes to school

919-962-4236

lajeune@hsrc.unc.edu